

# Astrosat and Chandrayaan-1 Some Evolutionary Considerations

# K Kasturirangan

Foundation Day Function Raja Ramanna Centre for Advanced Technology, Indore 19 February 2008



The ROHINI satellite



**Rohini Satellite** 

**Rohini Sounding Rockets** 

Hard X-ray Detector: Balloon Payload

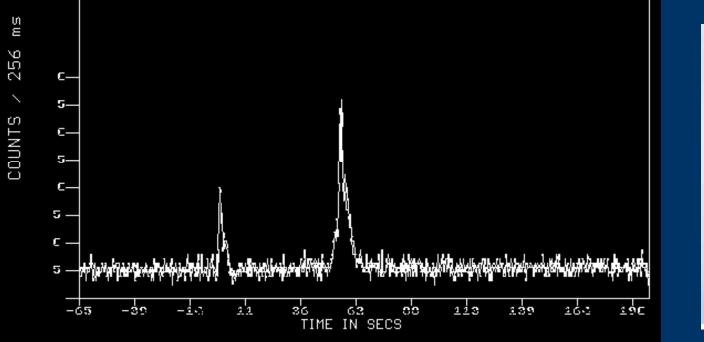
Balloon Launch at Hyderabad




#### Homi Bhabha Flying a Balloon

# Gamma Ray Burst experiment on SROSS (1994)

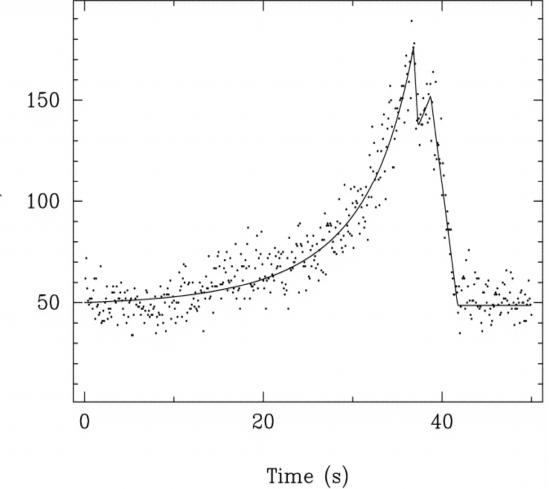


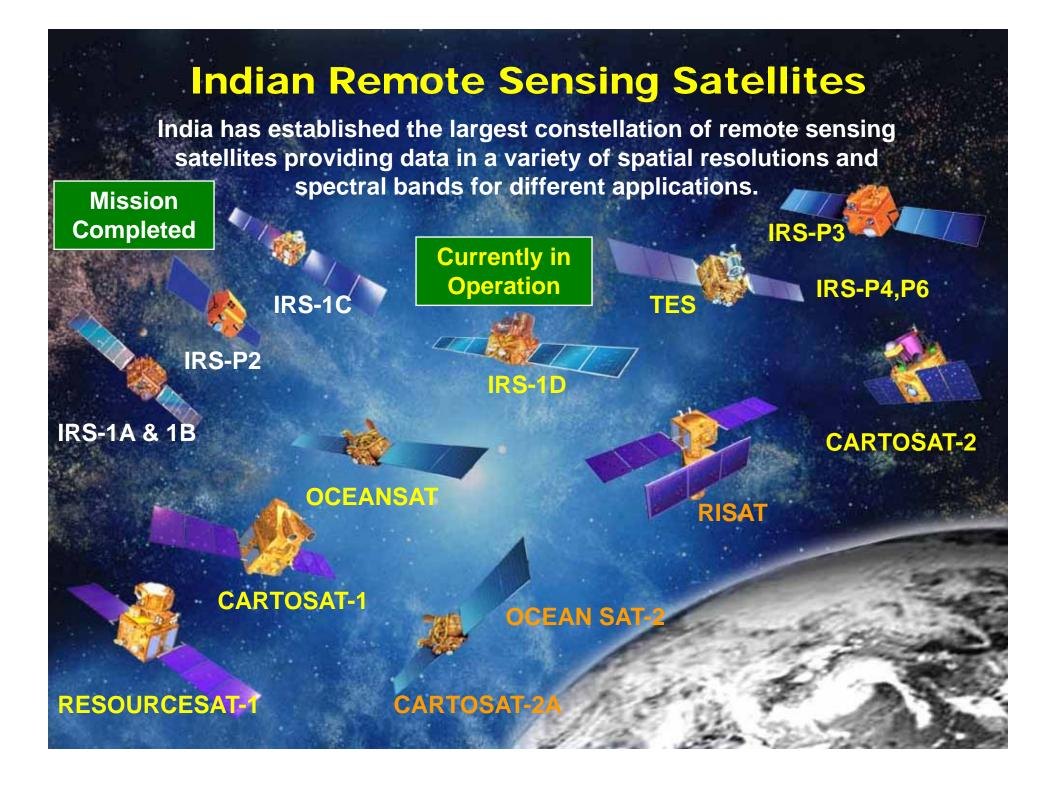






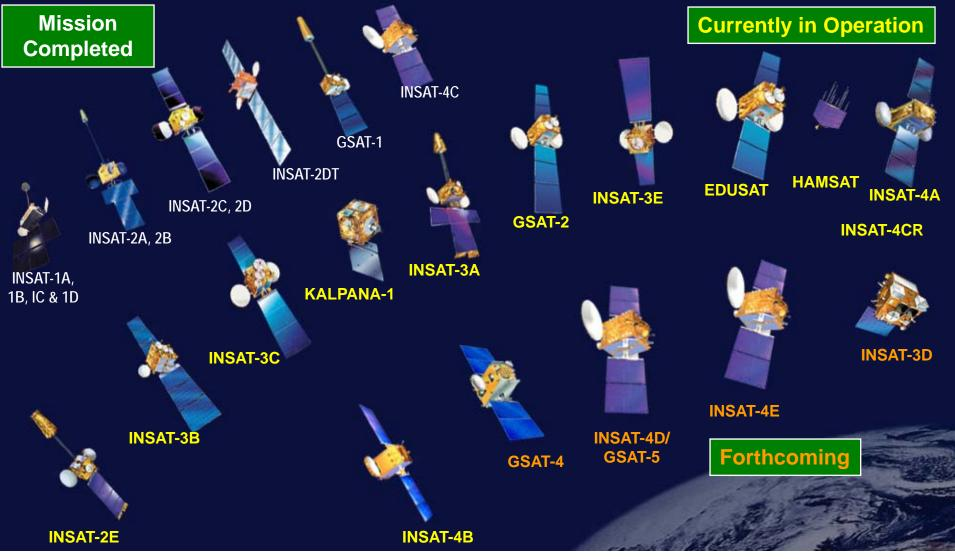
# IXAE on IRS-P3 (1996)





### **INSAT Satellites**

Indian National Satellite (INSAT) System established in 1983, is a multipurpose system for telecommunications, television broadcasting and radio networking, meteorology and disaster warning.



### **ISRO LAUNCHERS**







	PSLV	GSLV	GSLV MKIII
Weight (T)	294	400	629
Payload (Kgs)	1500 SSO	2250 GTO	4000 to 4500 GTO
Flights	11 (1993-07)	5 (2001-07)	

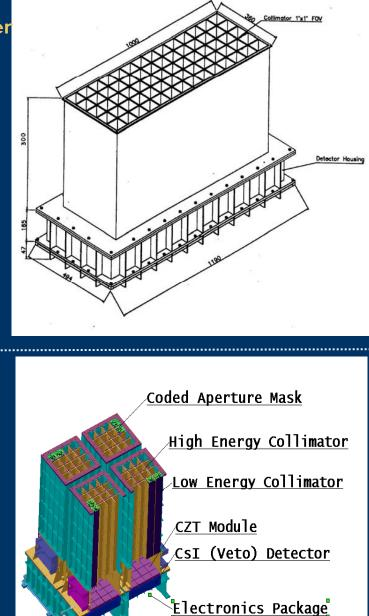
# **Scientific objectives of ASTROSAT**

- To understand the broad-band x-ray emission spectrum in cosmic sources.
- To study correlated intensity variations over time in the visible, UV, soft and hard X-ray bands to address the origin of radiation in the different wave bands.
- Search for black hole sources by limited surveys in the galactic plane.
- Measure magnetic fields of neutron stars by detection and studies of cyclotron lines in the X-ray spectra of X-ray pulsars.
- Detect and locate new transient X-ray sources.
- Multi-band survey covering Ultra-violet band from 130-300 nm and X-ray band from 0.3 - 100 keV.
- Deep surveys of selected regions of the sky to detect faint quasars to study their clustering and large scale structures, and obtain UV fluxes from very distant galaxies.

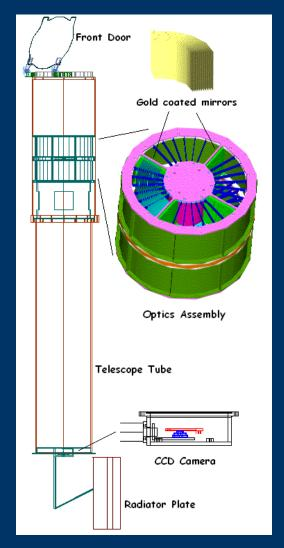
#### Large Area Xenon Proportional Counter (LAXPC)

Energy Range 2 – 80 keV Effective area ~ 6000 cm<sup>2</sup>

**CZT imager** 

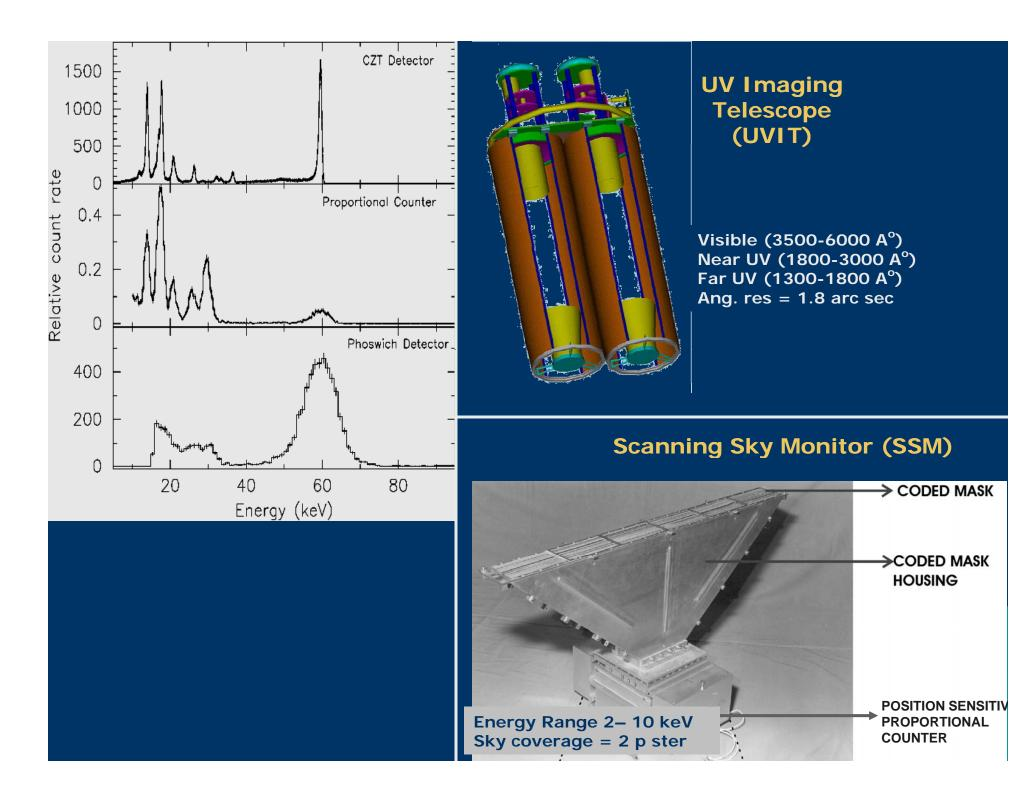


#### Energy Range 0.5 – 8 keV Focal length = 2 m Effective area ~ 200 cm<sup>2</sup>

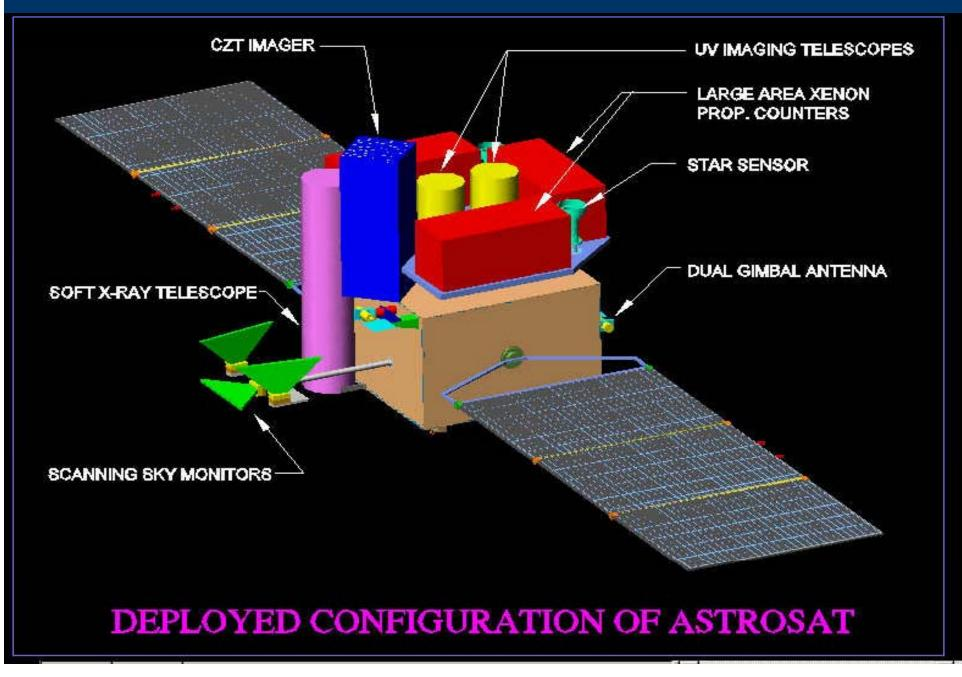


Soft X-ray telescope (SXT)

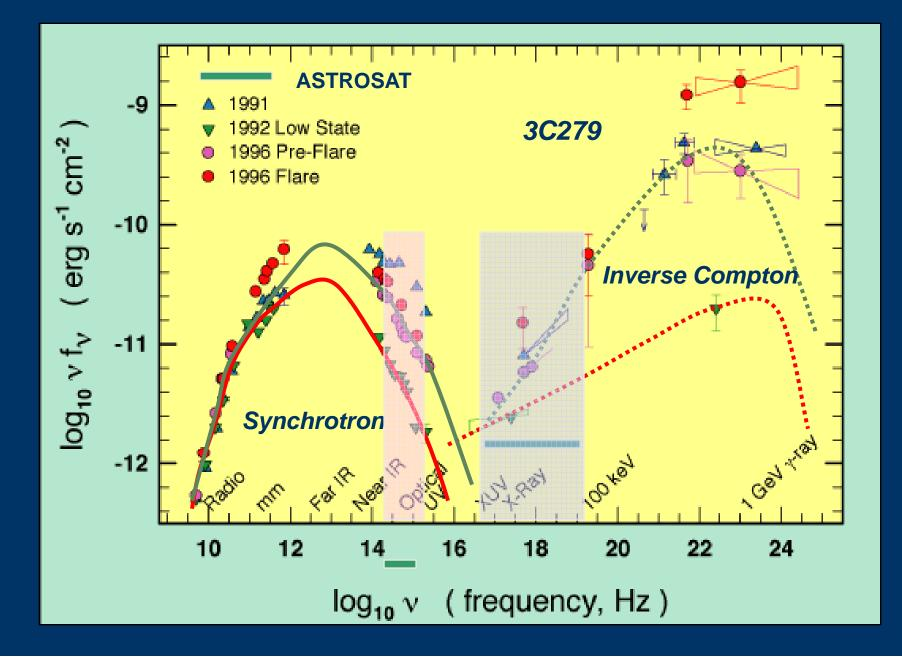
Energy Range 10 – 100 keV Resolution = 5% @ 60 keV Effective area ~ 1000 cm<sup>2</sup>



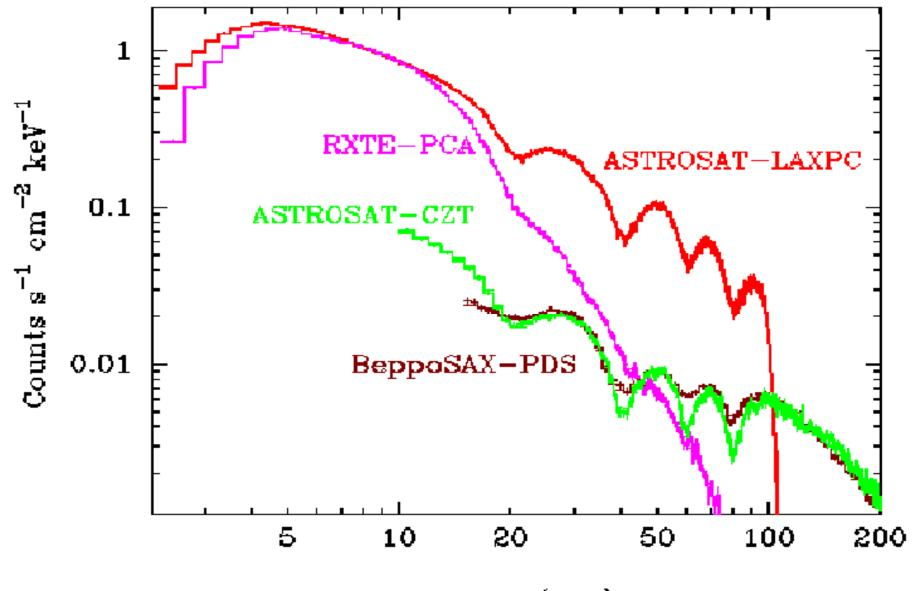
# ASTROSAT



### Simultaneous Multiwavelength Coverage: Spectral



# **Detection of Cyclotron Lines**




Energy (keV)

Early work on Lunar Science

### Remote sensing

- Resourcesat
- Cartosat (2.5 m steroescopic resolution)



### **CHANDRAYAAN-1:** India's Mission to the Moon

- Will address some of the outstanding questions concerning the origin and evolution of the Moon.
- Will give impetus to planetary research through a committed long-term program.
- Will provide unique opportunities to upgrade several areas of technology, and
- Will help to create a cadre of young scientists who can also participate in future international planetary missions.














### Understanding the origin and Evolution of the Moon

### **Physical Properties of the Moon**

Topography Gravity Magnetic Field Radiation Environment



The bulk chemistry of Moon

### Nature of the Lunar Crust

The Lunar Far-side: Rock types, Chemistry

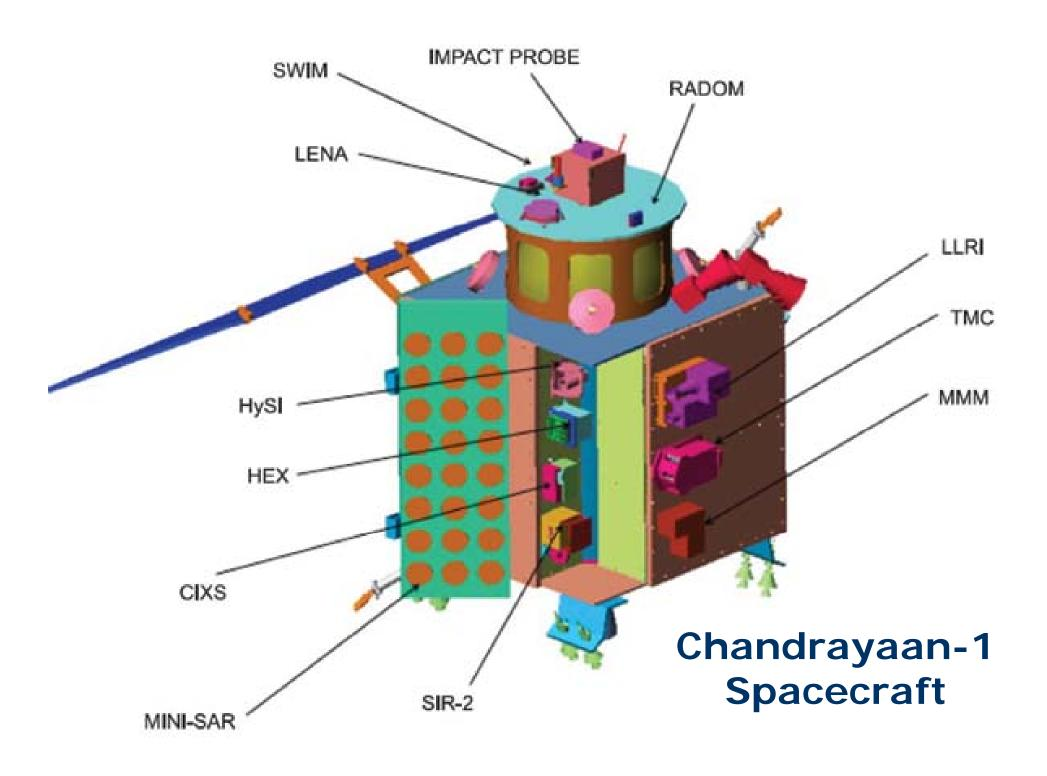
Special Regions of Interest: Polar Regions ,

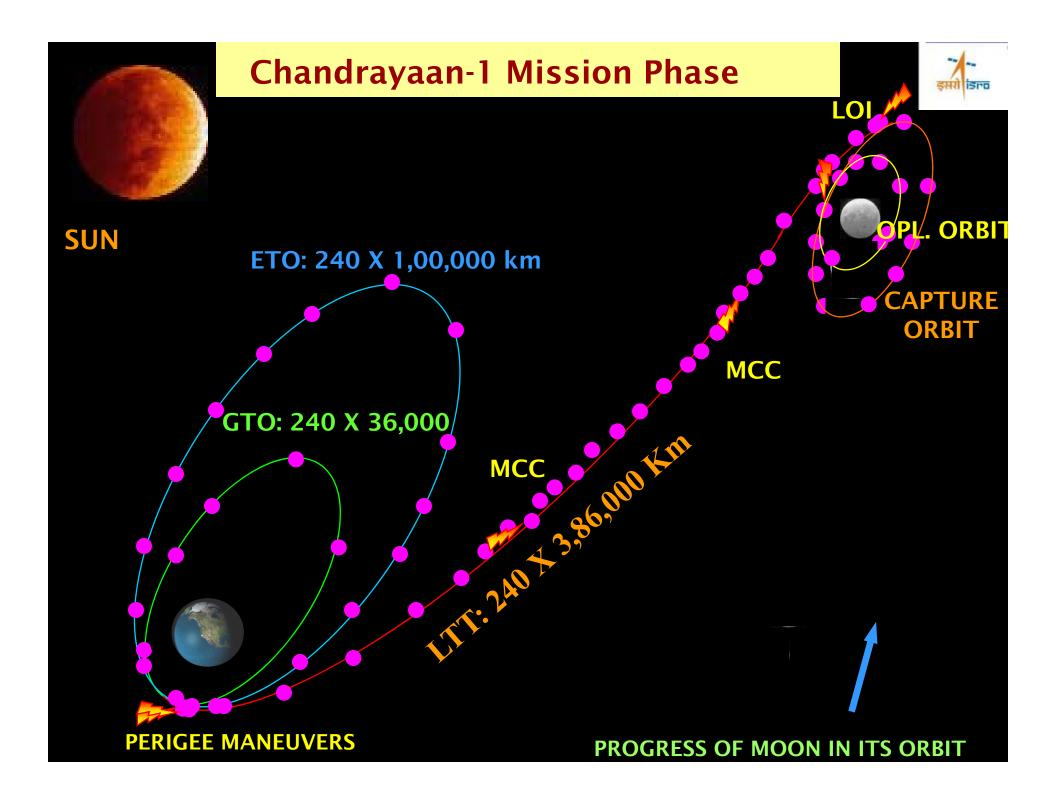
South Pole Aitken Region,

Selected Basins and Craters with central uplift

Nature of Volatile Transport on Moon (Water on Moon?)

Chandrayaan-1 payloads					
Payload	Sensor Configuration	Wavelength/ energy Range	Spatial Resolution	Objective	
Hyperspectral imager (HySI)	Wedge filter pixelated imager	0.4–0.92 μm with 15 nm resolution using 64 channels	80 m	Areal mapping of minerals	
Infra red spectrometer (SIR-2)	Grating spectrometer	0.93–2.4 μm	100 m	Linear mapping Of minerals	
Moon Mineral Mapper (M <sup>3</sup> )	Grating spectrometer and HgCdTe detector	0.7 to 3.0 μm with 10 nm resolution	30 m	Areal mineral and resource (water, organics) mapping	
Terrain mapping Camera (TMC)	Three stereo cameras with pixelated detectors	Panchromatic	10 m areal 5 m elevation	Topographic mapping	
Laser Ranging (LLRI)	Pulsed Nd-Yag laser with optical system	1064nm	Elevation 10 m	Topography, Chandrayaan altimetry	
X-ray Fluorescence spectrometer (C1XS)	Swept charged CCD	1–10 kev	20 km	Chemical mapping (Mg, Al, Si, Ca, Ti, Fe)	
Solar X-ray Monitor (XSM)	Si pin diode	2–10 kev	_	Solar X-ray spectrum	
High energy X-ray spectrometer (HEX)	CdZnTe detector	20–250 kev	40 km	Th, <sup>210</sup> Pb mapping	
Synthetic Aperture Radar (mini SAR)	Radar, Scatterometer and altimeter	2.4 GHz	100 m	Soil properties Topography, altimetery	
Neutral atom analyzer (SARA)	Mass spectrometer and solar wind monitor	10ev-kev	100 m	atmospheric neutrals (H-Fe) composition, Magnetic anomalies,	
Radiation Dose Monitor (RADOM)	Si semiconductor	>8kev	-	Radiation dose	





"No Country which wishes to play a leading part in the world can afford to neglect pure or long term research"

Homi J Bhabha

